# Geochemical characteristics and genetic types of crude oils from Qinjiatun and Qikeshu oilfields in the Lishu Fault Depression, Songliao Basin, northeastern China

ZENG Wei<sup>1,2</sup>, LIU Haiyu<sup>1,2</sup>, and ZHANG Min<sup>1,2\*</sup>

<sup>1</sup> School of Earth Environment and Water Resources, Yangtze University, Wuhan 430100, China

<sup>2</sup> Key Laboratory of Exploration Technologies for Oil and Gas Resources, Ministry of Education, Yangtze University, Wuhan 430100, China

\* Corresponding author, E-mail: zmjpu@163.com

Received March 10, 2013; accepted May 15, 2013 © Science Press and Institute of Geochemistry, CAS and Springer-Verlag Berlin Heidelberg 2014

**Abstract** The Qinjiatun and Qikeshu oilfields are new Mesozoic petroleum exploration targets in Lishu Fault Depression of Songliao Basin, northeastern China. Currently, researches on geochemistry of crude oils from Qinjiatun and Qikeshu oilfields have not been performed and the genesis of oils is still uncertain. Based on bulk analyses, the crude oils in the Qinjiatun and Qikeshu oilfields of Lishu Fault Depression from the Lower Cretaceous can be classified as three types. Type I oils, from Quantou and Denglouku formations of Qikeshu oilfield, are characterized by high  $C_{24}$ tetracyclic terpane/ $C_{26}$ tricyclic terpanes ratios, low gammacerance/ $C_{30}$ hopane ratios, tricyclic terpanes/hopanes ratios,  $C_{29}$ Ts/ $C_{29}$ norhopane ratios and 17 $\alpha$ (H)-diahopane/17 $\alpha$ (H)-hopane ratios, indicating a brackish lacustrine facies. Type II oils, from Shahezi Formation of Qikeshu oilfield show low  $C_{24}$ tetracyclic terpanes, high gammacerance/ $C_{30}$ hopane ratios, tricyclic terpanes/ $C_{26}$ tricyclic terpanes ratios, thus suggesting that they originated from source rocks deposited in a weak reducing brackish lacustrine environment, or clay-rich sediments. Type III oils, from some wells of Qikeshu oilfield have geochemical characteristics intermediate between those two types and may be mixture of type I and II oils.

Key words Songliao Basin; Lishu Fault Depression; crude oil; geochemistry; genesis

## **1** Introduction

The biological marker compounds of crude oils preserve molecular structure of various compounds that constitute the organisms. Biomarkers are widely used in the petroleum industry for studying oil/oil and oil/source rock correlations (Zhang Min et al., 2006; Li Hongbo et al., 2008; Mohammed et al., 2011) and source rock attributes, including depositional environment, kerogen type and maturity for migrated oil of uncertain origin (Moldowan et al., 1985; Peters and Moldowan, 1993; Peters et al., 2005).

Lishu Fault Depression is located in the southeast uplift of Songliao basin, northeastern China, covering total area of about 3100 km<sup>2</sup>. Through 20 years of petroleum exploration, nine oilfields and a number of oil bearing structures have been found in this region with the proven reserves of about  $4435 \times 10^4$  t. Despite the relatively long history of oil exploration, several important issues regarding aspects of Lishu Fault Depression petroleum system still remain uncertain. For example, no oil/oil and oil/source rock correlations have been reported and geochemical studies on Lishu Fault Depression are relatively few. Recently, reports on source rock evaluation (Zhang Jun, 2010), hydrocarbon accumulation timing (Zhou Zuoming et al., 2012) and dynamic evaluation of oil-gas resources (Zhang Xi et al., 2013) appear, but very few evaluate the biomarker distributions of crude oils (Chen Xiaohui, 2012). So, this study is focused on the crude oils from the Qinjiatun and Qikeshu oilfields of Lishu Fault Depression, and systematically analyzes the geo-



chemical characteristics of the crude oils. Types of crude oils are also distinguished.

# **2** Geological setting

Songliao Basin is a large-scale Mesozoic-Cenozoic continental petroliferous basin in northeastern China. The Lishu Fault Depression is located in southern part of the southeast uplift of the Songliao Basin, which developed from Late Jurassic to Early Cretaceous, belonging to a separate hydrocarbon depression. Qinjiatun oilfields are situated in eastern slopes of Lishu Fault Depression within Qinjiatun north-east trending large nose structure, where Quantou and Denglouku formations are the main oilproducting intervals. The Qikeshu oilfield is seated in the central uplift belt edge of Lishu Fault Depression, east of Shiwu oilfield and west of Qinjiatun oilfield.

#### 3 Sampling and experimental method

A set of twenty-seven oil samples were collected from Qinjiatun and Qikeshu oilfields. Twenty-two samples were collected from Qinjiatun oilfield, including SN106, SN107, SN121, SN122, SN142, SN143 and SN106 blocks, which are concentrated in Quantou Formation and Denglouku Formation. Other 5 samples were collected from Shahezi Formation of Qikeshu oilfield, including SW8, SW9, and SW11 wells oils.

Samples were analyzed by gas chromatography-mass spectrometry (GC-MS) to detect the distribution of saturated hydrocarbons. A HP 5973 mass spectrometer coupled with a HP 6890 GC and equipped with a 30 m (0.25 mm i.d., 025  $\mu$ m in film thicknesses) HP-5MS fused silica capillary column was used for GC-MS analysis. The GC for the analysis was temperature-programmed as being heated for 1 minute at 50°C, then increasing from 50 to 100°C at a rate of 20°C/min, and from 100 to 315°C at a rate of 3°C/min and at 315°C for 18 minutes. Helium was used as the carrier gas with a rate of 1.0 mL/min and the ionization source was operated at 70 eV.

## 4 Bulk properties of crude oils

The vast majority of crude oil samples are black; a few of them are yellow and mainly from Quantou Formation of Qinjiatun Oilfield and Shahezi formation of Qikeshu oilfield. Those oil samples show wide variations in the wax content, ranging from 1.91% to 39.56%, with the density of 0.83–0.90 g/cm<sup>3</sup> at 20°C. The viscosity of crude oils is concentrated in the 6.26-24.77 mPa.s (50°C), and the freezing points are all between 11 and 24°C. And those samples are low in sulfur (<0.1%), reflecting that those oils probably derived from lacustrine depositional environment, or clay-rich sediments (Tissot and Welte, 1984).

#### **5** Results and discussion

#### 5.1 n-Alkanes and isoprenoid alkanes

As seen in Fig. 1, *n*-alkanes of the crude oils from Qinjiatun and Qikeshu oilfields mostly present a unimodal to slightly bimodal distribution pattern with a predominance of medium molecular weight compounds ( $nC_{19}$ ,  $nC_{21}$  or  $nC_{23}$ ). Typically, the crude oil from SW11 well displays a unimodal hydrocarbon pattern with the short-chain  $C_{10}$  *n*-alkane dominating, which shows the typical condensate oil characteristics. Accordingly, the investigated samples are characterized by OEP and CPI values of 1.0-1.2,  $nC_{21}$ - $nC_{22}$ + ratios generally higher than 1.0 and Pr/Ph ratios between 0.86 and 1.76, indicating that those oils, as a whole, show a relatively higher maturity and corresponding source deposited under weak-reducing to reducing sedimentary conditions (Didyk et al., 1978).

# 5.2 Sesquiterpenes

The drimane series are often ascribed to input from prokaryotes bacteria, and the relative abundance of rearranged drimanes is closely related to the oxidation-reduction conditions of the depositional environment (Peters and Moldowan, 1993). As shown in Fig.1, most crude oil samples present a low content of diadrimanes and a strong dominance of  $C_{15}$  drimanes, whose dia $C_{15}/C_{15}$  ratios are between 0.41 and 0.69. In particular, the oil sample from SW11 well displays a strong predominance of rearranged drimanes, and the corresponding ratio is 3.35. The special drimanes distribution characteristics of SW11 wells crude oil probably imply a relatively weak reducing depositional setting.

#### 5.3 Tricyclic terpanes and hopanes

The terpane biomarkers of the oil samples have the feature of abundant pentacyclic terpanes, and relatively low concentrations of tricyclic terpanes. The carbon number distribution is characterized by the highest peak at C<sub>23</sub>, suggesting a terrigenous environment (Aquino et al., 1983). Tricyclic terpanes are generally believed to be a contribution of organic matter from algae or microorganisms, while the significant content of a C<sub>24</sub> tetracyclic terpane is correlatable with low saline, non-marine conditions and higher plant material (Aquino et al., 1983). The ratios C<sub>24</sub>tetracylic/C<sub>26</sub>tricyclic terpane of and tricyclic terpanes/hopanes of Qinjiatun oilfield are in the

ranges of 0.4–0.5 and 0.1–0.15, respectively. By contrast, oils from the Qikeshu oilfield exhibit lower  $C_{24}$ tetracylic/ $C_{26}$ tricyclic terpane ratios, mostly in the range of 0.14–0.25, whilst the tricyclic terpanes/ hopanes ratios of these oils are relatively higher, ranging from 0.47 to 4.17. It was suggested that crude oils from Qinjiatun oilfield have a larger contribution of terrigenous organic material.

The most important feature of terpane distributions for those oils is the significant variation in the abundance of 17a(H)-diahopanes relative to other terpenoid components. There are two extremes of terpane distributions between Qinjiatun and Qikeshu oilfields as shown in the m/z 191 mass chromatograms (Fig. 4). As seen from Table 1 and Fig. 3, crude oils from Qinjiatun oilfield are dominated by  $17\alpha(H)$ -hopanes, whose gammacerane/C<sub>30</sub>-hopane ratios vary from 0.29 to 0.44, with low abundance of  $C_{29}$ Ts and  $C_{30}$  diahopane. Nevertheless, the hopanes distribution of the crude oils from Qikeshu oilfield shows a dominance of  $17\alpha(H)$ -diahopanes and  $18\alpha(H)$ -norneohopanes, with high contents of C<sub>29</sub>Ts and C<sub>30</sub> diahopane. Their gammacerane/C<sub>30</sub>-hopane ratios range from 0.46 to 0.50. It is generally believed that high content of diahopanes indicates catalytic effect of clay minerals under oxic-suboxic conditions (Sinninghe et al., 1995; Zhu Yangming et al., 2007). Therefore, the relative high abundance of  $17\alpha(H)$ diahopanes of Qikeshu oilfield oils illustrates that the oils deposited under a more oxydic conditions than the oils from Qinjiatun oilfield.

Most oils are mature oils as indicated by  $C_{31}22S/(22S+22R)$  (0.58–0.6) and Ts/(Ts+Tm) (0.47–0.77) homohopane isomerized parameters.

# 105

#### **5.4 Steranes**

The distribution of steranes is best studied with GC/MS by monitoring ion m/z 217 (Fig. 4). Huang Wenyen and Meinschein (1979) proposed that a predominance of  $C_{29}$ sterols (steranes) indicate a strong contribution from organic matter of higher plants, whereas a dominance of  $C_{27}$  steranes suggests a dominance of plankton. All those crude oil samples present a general higher abundance of  $C_{29}$  regular steranes, as seen in Fig. 4, illustrating a strong contribution of organic matter from terrigenous higher plants.

The sterane maturity parameters of  $\alpha\alpha\alpha$  C<sub>29</sub>20S/ (20S+20R) and C<sub>29</sub> $\beta\beta/(\beta\beta+\alpha\alpha)$  for all these oil samples (Table 1) individually range from 0.48 to 0.60 and 0.35–0.54, respectively. Both of them are close or reach their equilibrium values (Mackenzie et al., 1984), indicating the attributes of mature oils.

Diasterane/sterane ratios are commonly used to distinguish carbonate-from clay-rich source rocks. Oils from Qinjiatun and Qikeshu oilfields exhibit a medium to high abundance of diasteranes (Table 1), which suggests clastic source rocks. On the other hand, the relatively high abundance of diasteranes in those samples from Qinjiatun oilfield implies generation of those oils from source rocks lean in clay minerals. It should be noted, however, that high diasterane/sterane ratios could be brought from high thermal maturity (Seifert and Moldowan, 1978). The maturity parameters based on  $\alpha\alpha\alpha C_{29}20S/(20S+20R)$  and  $C_{29}\beta\beta/(\beta\beta+\alpha\alpha)$  for the oil samples (Table 1) indicate that the high diasterane ratios of oils from Qinjiatun oilfield are not simply due to thermal maturity effects.

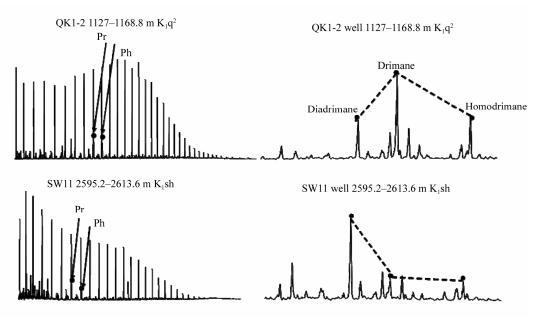


Fig.1. Distribution of n-alkanes and drimane series in representative oils from Qijiatun and Qikeshu oilfields (m/z 85 and m/z 191).

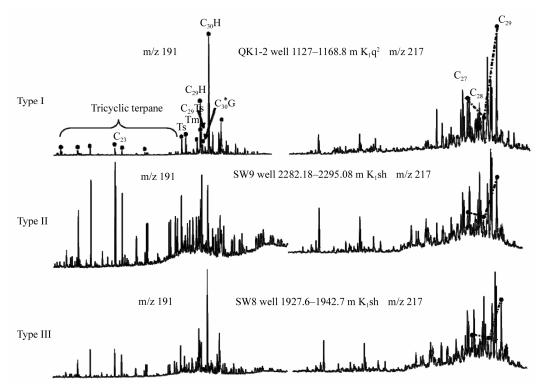


Fig. 2. Distribution of steranes and terpanes in representative oils from Qijiatun and Qikeshu oilfields.

Table 1 Geochemical parameters in typical crude oils samples from Qinjiatun and Qikeshu oilfields												
Area	Well No.	Depth (m)	Formation	1	2	3	4	5	6	7	8	9
	SW8	1927.56-1942.7	K <sub>1</sub> sh	0.25	0.47	0.46	1.62	0.34	0.78	0.30	0.41	0.59
	SW8-1	1865.6-1867	$K_1$ sh	0.25	0.47	0.46	1.64	0.30	0.79	0.32	0.34	0.59
Qikeshu	SW8-2	1962.8-2000.3	$K_1$ sh	0.25	0.47	0.50	1.62	0.32	0.74	0.31	0.38	0.59
	SW9	2282.18-2295.08	$K_1$ sh	0.14	1.40	0.69	3.33	1.22	1.56	0.31	0.41	0.60
	SW11	2595.2-2613.6	$K_1$ sh		4.17		4.69	10.6	1.62	0.81		0.56
	QK1-2	1127-1168.8	$K_1q^2$	0.50	0.11	0.28	0.89	0.10	0.46	0.42	0.34	0.52
	QK121-1	1001.3-1060.4	$K_1d$	0.41	0.12	0.25	1.44	0.14	0.59	0.45	0.39	0.53
	QK121-4	1024-1109.5	$K_1d$	0.40	0.12	0.25	1.45	0.14	0.56	0.45	0.37	0.52
	QK121-6	1069–1088	$K_1d$	0.40	0.13	0.26	1.46	0.14	0.52	0.51	0.31	0.50
	QK121-7	1009.4-1235	$K_1q^2$	0.41	0.13	0.23	1.50	0.14	0.56	0.50	0.34	0.50
	QK122-12	1008.8-1026.5	$K_1q^2$	0.41	0.10	0.35	1.42	0.12	0.51	0.46	0.32	0.49
	QK122-14	1013.8-1026	$K_1q^2$	0.42	0.11	0.25	1.43	0.12	0.50	0.45	0.37	0.52
	QK122-16	1003.6-1013	$K_1q^2$	0.41	0.11	0.24	1.42	0.12	0.50	0.44	0.32	0.48
	QK122-20	1011-1023	$K_1q^2$	0.42	0.11	0.23	1.38	0.12	0.52	0.40	0.31	0.49
	QK122-21	1062.9-1067.9	$K_1q^2$	0.41	0.11	0.22	1.37	0.12	0.50	0.39	0.30	0.48
	QK122-8	1015-1023.5	$K_1q^2$	0.42	0.11	0.21	1.42	0.11	0.52	0.45	0.31	0.49
Qinjiatun	QK129-1	945.6-1013.4	$K_1q^2$	0.43	0.12	0.24	1.47	0.13	0.52	0.38	0.37	0.53
	QK142-20	1016.2-1033	$K_1q^2$	0.41	0.12	0.27	1.43	0.14	0.52	0.41	0.35	0.53
	QK142-3	1130-1144	$K_1q^2$	0.40	0.11	0.25	1.52	0.12	0.49	0.43	0.32	0.49
	QK142-4	1053.4-1055.2	$K_1q^2$	0.39	0.11	0.27	1.43	0.14	0.55	0.42	0.34	0.49
	QK142-7	1132-1065	$K_1q^2$	0.42	0.12	0.21	1.46	0.13	0.49	0.44	0.34	0.49
	QK142-8	953-995.7	$K_1q^2$	0.39	0.11	0.31	1.34	0.15	0.64	0.43	0.36	0.54
	QK5-13	1439–1447	$K_1q^2$	0.43	0.11	0.27	0.90	0.08	0.44	0.42	0.32	0.54
	QK1-3	1448.6-1467.6	$K_1q^2$	0.53	0.10	0.39	0.91	0.10	0.49	0.43	0.31	0.48
	QK3-1	1441.2-1446.6	$K_1d$	0.52	0.15	0.22	1.83	0.19	0.65	0.46	0.34	0.49
	SN107A	1331.8-1338.2	$K_1 sh$	0.34	0.12	0.26	1.31	0.15	0.61	0.45	0.38	0.55
	QK143-1	1410-1433.4	$K_1q^2$	0.44	0.12	0.27	1.31	0.16	0.60	0.45	0.35	0.53
	QK21	1906.6-1926.6	$K_1q^2$	0.45	0.47	0.46	1.62	0.34	0.78	0.46	0.35	0.50

 Table 1
 Geochemical parameters in typical crude oils samples from Qinjiatun and Qikeshu oilfields

Note: 1.  $C_{24}$  tetracylic/ $C_{26}$  tricyclic terpane; 2. tricyclic terpanes/hopanes; 3. gammacerane/ $C_{30}$ hopane; 4. Ts/(Ts+Tm); 5.  $C_{30}$ diahopane/ $C_{30}$ hopane; 6.  $C_{29}$ Ts/ $C_{29}$ hopane; 7.  $C_{27}$ diasterane/ $C_{27}$ sterane; 8.  $C_{27}/C_{29}$  regular steranes; 9.  $C_{29}$  sterane20S/(20S+20R).

### 6 Classification of crude oils

Among the biomarker compounds,  $C_{29}$ Ts/ $C_{29}$  hopane and  $C_{30}$  diahopane/ $C_{30}$  hopane are good indicators of sedimentary environment, as well as effective parameters of oil-to-oil or oil-to-source rock correlations (Wang Chunjiang et al., 2000). It can be seen from Fig. 3 that crude oils in the Qinjiatun and Qikeshu region can precisely be divided into three types. Type I oils are mainly distributed in Quantou and Denglouku formations of Qinjiatun oilfield which are represented by crude oil collected from QK1-2 well (Fig. 2). Type II oils are located in Shahezi Formation of Qikeshu oilfield, including SW9 and SW11 oils; Type III oils are also from Qikeshu oilfield, including SW8-1, SW8-2, SW8 oils, and mixed oils.

Distinguishing biomarker ratios and indices showing differences in the oil types are listed in Table 2. Different types of crude oils represent different genesis. Type I oils are characterized by high C<sub>24</sub>tetracyclic terpane/C<sub>26</sub>tricyclic terpanes ratios, low gammacerance/C<sub>30</sub>hopane ratios, tricyclic terpanes/ hopanes ratios,  $C_{29}$ Ts/ $C_{29}$ norhopane ratios, and 17 $\alpha$ (H)-diahopane/17α(H)-hopane ratios, indicating brackish lacustrine facies. Type II oils show low C24tetracyclic terpane/C<sub>26</sub>tricyclic terpanes, high gammacerance/ $C_{30}$ -hopane ratios, tricyclic terpanes/hopanes ratios.  $C_{29}$ Ts/ $C_{29}$ norhopane and C<sub>30</sub>diahopane/  $C_{30}$  hopping ratios, thus suggesting that they originated from source rocks deposited in a reducing-slight brackish lacustrine environment, or clay-rich sediments. Type III oils have geochemical characteristics intermediate between those two types and may be the mixture of type I and II oils.

# 7 Conclusions

Based on the detailed analysis and description of the geochemical characteristics of crude oils, it can be found that, as a whole, oils from Qinjiatun-Qikeshu region are originated from source rocks deposited lacustrine environment, in the maturity stage, and have a large contribution of higher plants.

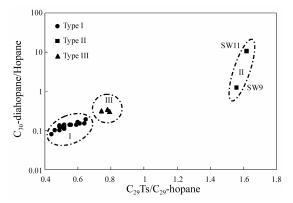


Fig. 3. Cross plot about parameters for dividing the oil types of crude oils.  $C_{29}Ts$ .  $18\alpha(H)$ -30-norneohopane;  $C_{29}Hopane$ .  $17\alpha(H)$ -30norhopane;  $C_{30}$ -diahppane.  $C_{30}$ - $17\alpha(H)$ -diahopane; hopane.  $C_{30}$ - $17\alpha$ (H)-hopane.

Classification of oils	Parameter and compound	Type I oil	Type II oils	Type III oils (mixed oils)	
Physical property	Color	Black	Yellow-tawny	Black	
	Ts/Tm	<1.83	>3.33	Intermediate between I and II	
	C <sub>29</sub> Ts/C <sub>29</sub> norhopane	<0.65	>1.56	Intermediate between I and II	
Classification parameter	C <sub>30</sub> diahopane/ C <sub>30</sub> hopane	<0.19	>1.22	Intermediate between I and II	
	Gammacerane/C <sub>30</sub> -hopane	< 0.39	>0.69	Intermediate between I and II	
	Tricyclic terpanes/hopane	<0.15	>1.40	Intermediate between I and II	
	Sesquiterpene distribution	C <sub>15</sub> diadrime <drimane< td=""><td>C<sub>15</sub>diadrimane &gt;drimane</td><td>Intermediate between I and II</td></drimane<>	C <sub>15</sub> diadrimane >drimane	Intermediate between I and II	
		Ts>Tm	Ts>>Tm	Ts>Tm	
Distribution pattern	Hopane distribution	C <sub>29</sub> norhopane >C <sub>29</sub> Ts >C <sub>30</sub> diahopane	C <sub>29</sub> norhopane <c<sub>29Ts <c<sub>30 diahopane</c<sub></c<sub>	$\begin{array}{l} C_{29}norhopane > \!\!C_{29}Ts \\ \leq \!\!C_{30}diahopane \end{array}$	
	Sterane distribution	$C_{27}R > C_{28}R$ $< C_{29}R$ sterane	$C_{27}R > C_{28}R$ $<< C_{29}R$ sterane	$C_{27}R > C_{28}R < C_{29}Rsteran$	
Distribution area	Distribution region	Qinjiatun oilfields	SW9 and SW11wells of Qikeshu oil- field	SW8, SW8-1 and SW8-2 wells of Qikeshu oilfield	

Table 2 Distinguishing biomarker parameters for different type of crude oils from Qinjiatun-Qikeshu oilfields

According to the assemblage characteristics of biomarkers in crude oils and their geochemical implications, crude oils from Qinjiatun and Qikeshu oilfields of Lishu Fault Depression can be roughly classified as three types. The three types of crude oils are different in regional distribution. Laterally, Type I crude oils occurred in Qinjiatun oilfield, Type II and mixed crude oils distributed in Qikeshu oilfield. Vertically, Type I oils were located in Quantou and Denglouku formations; Type II oils appear in the lower layer of Shahezi Formation; and Type-III (the mixed crude oils) are in the upper layer of Shahezi Formation.

**Acknowledgements** This research project is financially supported by the National Natural Science Foundation of China (Grant No. 41272170).

#### References

- Aquino Neto F.R., Trendel J.M., Restle A., Connan J., and Albrecht P.A. (1983) Occurrence and formation of tricyclic and tetracyclic terpanes in sediments and petroleum. In *Advances in Organic Geochemistry* (ed. Bjorùy M.) [M]. pp.659–667. John Wiley & Sons, New York.
- Chen Xiaohui (2012) Study on the Origin and Accumulation of Deep Oil and Gas in Lishu Fault Depression in Southern Song-Liao Basin [D]. Department of Geochemistry of Yangtze University, Hubei (in Chinese with English abstract).
- Didyk B.M., Simoneit B.R.T., Brassell S.C., and Eglinton G. (1978) Organic geochemical indicators of paleoenvironmental conditions of sedimentation [J]. *Nature*. 272, 216–222.
- Huang Wenyen and Meinschein W.G. (1979) Sterols as ecological indicators [J]. Geochimica et Cosmochimica Acta. 43, 739–745.
- Li Hongbo, Zhang Min, Zhang Chunming, and Peng Dehui (2008) Geochemical characteristics and genetic types of crude oil from the Tertiary system in the southern part of western Qaidam Basin, Northwest China [J]. Chinese Journal of Geochemistry. 27, 285–290.
- Mackenzie A.S. (1984) Application of biomarkers in petroleum geochemistry. In Advances of Petroleum Geochemistry (eds. Brooks J. and Welte

D.) [M]. pp.115-214. Academic Press.

- Mohammed Hail Hakimi, Wan Hasiah Abdullaha, and Mohamed Ragab Shalabya (2011) Organic geochemical characteristics of crude oils from the Masila Basin, eastern Yemen [J]. *Organic Geochemistry*. **42**, 465–476.
- Moldowan J.M., Seifert W.K., and Gallegos E.J. (1985) Relationship between petroleum composition and depositional environment of petroleum source rocks [J]. American Association of Petroleum Geologists Bulletin. 69, 1255–1268.
- Peters K.E. and Moldowan J.M. (1993) The Biomarker Guide: Interpreting Molecular Fossils in Petroleum and Ancient Sediments [M]. Prentice Hall, New Jersey.
- Peters K.E., Walters C.C., and Moldowan J.M. (2005) *The Biomarker Guide* [M]. pp.1155. Second ed. Cambridge University Press, UK.
- Sinninghe Damste Jaap S., Van Duin Adri C.T., Hollander David, Kohnen Math E.L., and De Leeuw Jan W. (1995) Early diagenesis of bacteriohopanepolyol derivatives: Formation of fossil homohopanoids [J]. *Geochimica et Comsmochimica Acta*. **59**, 5141–5147.
- Seifert W.K. and Moldowan J.M. (1978) Applications of steranes, terpanes and mono-aromatics to the maturation, migration and source of crude oils [J]. *Geochimica et Cosmochimica Acta*. 42, 77–95.
- Tissot B.P. and Welte D.W. (1984) *Petroleum Formation and Occurrence* [M]. Springer-Verlag, New York.
- Wang Chunjiang, Fu Jiamo, Sheng Guoying, Xiao Qianhua, Li Jinyou, Zhang Yali, and Piao Mingzhi (2000) Geochemical properties and application of 18α(H)-norneohopanes and17α(H)-diahopanes [J]. Chinese Science Bulletin. 45, 1742–1748.
- Zhu Yangming, Zhong Rongchun, Cai Xunyu, and Luo Yi (2007) Composition and origin approach of rearranged hopanes in Jurassic oils of central Sichuan Basin [J]. *Geochimica*. 36, 253–260.
- Zhang Min, Huang Guanghui, and Hu Guoyi (2006) Reservoir geochemistry of the Tazhong Oilfield in the Tarim Basin, China, Part I. Geochemical characteristics and genetic classification of crude oils [J]. *Chinese Journal of Geochemistry*. 25, 328–331.
- Zhang Xi, Song Zhengxiang, Xu Wen, and Li Zhongbo (2013) Dynamic evaluation of oil-and-gas resources of Lishu Fault Depression in Songliao Basin [J]. Petroleum Geology & Experiment. 35, 224–230.
- Zhang Jun (2010) Source rock evaluation of Yingcheng Formation from Lishu Fault Depression in South Part of Songliao Basin [J]. Journal of Oil and Gas Technology. 32, 45–48 (in Chinese).